# 


# Program Overview 5/23/23

2023 MORRIS COUNTY TRAIL CONSTRUCTION GRANT PROGRAM

# MORRIS COUNTY TRAIL PROGRAM

### **AGENDA**

- Background of Program
- Eligibility
- General Requirements
- Basics Funding Categories
- Application Process
- Resources
- Evaluation Process
- Lessons Learned




Summary of Awards

	YEAR	Number of Awards	Total Funds <u>Awarded</u>	Miles of Trail	M
	2016	7 Grants Awarded	\$455,678.50	3.55	
	2017	5 Grants Awarded	\$514,915.20	3.32	
	2018	6 Grants Awarded	\$797,713.35	3.33	
	2019	6 Grants Awarded	\$827,412.73	2.76	
	2020	3 Grants Awarded	\$619,058.53	2.83	
	2021	10 Grants Awarded	\$926,498.00	6.20	
	2022	8 Grants Awarded	\$528,264.80	4.23	
)U		45 Grants Awarded	\$4,669,541.11	26.22 miles	

MORRIS COUNTY
TRAIL
PROGRAM

**2023 MORRIS CO** 

## Program Funding




- Source: Preservation Trust Fund, via Voter
  Referendum, approved by 3:1, Nov. 4, 2014, dedicate
  portion of funding toward trail development
- 2023 Estimate:
  - \$1.5 Million (2022 taxes)

## Purpose



To distribute grants for the design & construction of trails to provide recreational trail use opportunities which benefit the communities and enhance the quality of life for the residents of Morris County.

## Structure




- Collaboration: Morris County Office of Planning & Preservation and Morris County Park Commission
- Advisory Committee: 9 Members including
  - 4 MCPC Recreational Trail Committee
  - 2 MC Office of Planning & Preservation and Division of Engineering Board or Committee
  - 3 At-Large from the Trail Community

## 2023 Schedule




- Pre-Application Meetings: May July 7, 2023
- Letter of Intent: Friday June 30, 2023
- Applications Due: Friday July 28, 2023 (Full Application)
- Application Review & Deliberations: August November 2023
- Committee Recommendations: November, 2023
- County Commissioners Announce Awards: December, 2023




### **ELIGIBILITY**

- All Morris County Municipalities
- Applications Submitted by Municipality
- Projects Managed by a Municipal Representative



### **GENERAL REQUIREMENTS**

- All trail projects must be constructed on permanently preserved public park land or private land with dedicated easements for recreational use
- 20% Match Required
- Program operates on a reimbursement basis only
- Applicants are limited to one application per year




### **GENERAL REQUIREMENTS**

- Applicants must be in good standing with previous grants
- Project Point Municipal Employee
- Applicants must convey project understanding
  - Scope of Work/Proposal
  - Construction Documents
- All Applicants Must Attend Pre-Application Meeting



### PRE-APPLICATION MEETING

- Required for All Applicants
- Review Program & Application Requirements
- Provide Feedback on Proposed Project
- Guide on Best Submission
- Deadline to Schedule (July 7)
- Contact <u>dchaplick@morrisparks.net</u> or 973-326-7605



### **AGENDA**

- Background of Program
- Eligibility
- General Requirements
- Basics Funding Categories
- Application Process
- Resources
- Evaluation Process
- Lessons Learned










### **FUNDING CATEGORY**

Design & Permitting Construction

- Minor (select criteria apply)
- Major (submit construction documents and permits)






### **DESIGN & PERMITTING**

Proposal to Prepare Final Products

- Construction Documents
  - 1. Final Design Plans & Details
  - 2. Bid Specifications
  - 3. Engineering Estimate
  - 4. Permit Approvals (pending with review verification)




### **DESIGN & PERMITTING**

### **Award Limits**

- Minimum = \$5,000
- Maximum = 15% of Estimated Construction Costs

### Schedule


- 2-Years to Complete Projects
- Interim Staff Reviews (30%, 60% & 90%)
- Consistent with Awarded Design & Best Practice



# CONSTRUCTION MINOR & MAJOR

### Final Products

- Completed Trail Facility
- Consistent with Awarded Design & Best Practice




# CONSTRUCTION MINOR

Criteria for Eligibility

- 1. Pre-Application
- 2. Costs \$70k & Under
- 3. Length is 1-mile or Less
- 4. Natural Surface
- 5. Slopes 8% or Under

- 6. Minimal Number of Major Features (walls, bridges, etc.)
- 7. Minimal or no Agency Reviews Required



# CONSTRUCTION MINOR & MAJOR

### **Award Limits**

- Min \$5,000
- Minor = Max of \$70,000
- Major = Max of 60% of funding available


## Project Type



**NEW CONSTRUCTION** – motorized & non-motorized (various types)

TRAIL ENHANCEMENT – improvements to existing trails to accommodate increased volume and/or make ADA compliant.

## **New Construction**








**2023 MORRIS COUNTY TRAIL CONSTRUCTION GRANT PROGRAM** 

## Trail Enhancement MORRIS COUNTY



- Trail Enhancement improvements to existing trails to accommodate increased volume and/or make ADA compliant.
  - Improvement to Design (i.e. width)
  - Change in Surface (i.e. dirt to asphalt)
  - > Deferred maintenance not eligible.
- Documentation Required
  - Existing Conditions Maps/Photos

# Trail Enhancement MORRIS COUNTY TRAIL. TRAIL.







**2023 MORRIS COUNTY TRAIL CONSTRUCTION GRANT PROGRAM** 


# Trail Enhancement MORRIS COUNTY TRAIL TRAIL







**2023 MORRIS COU** 



### **AGENDA**

- Background of Program
- Eligibility
- General Requirements
- Basics Funding Categories
- Application Process
- Resources
- Evaluation Process
- Lessons Learned







## Application Process MORRIS COUNTY



- 1. LETTER OF INTENT (Friday June 30)
- 2. APPLICATION (Friday July 29)

### Website:

Trail Construction Grant Program – Morris County, NJ (morriscountynj.gov)

2023 MORRIS COUNTY TRAIL CONSTRUCTION GRANT PROGRAM

PROGRAM

### 2023 TRAIL CONSTRUCTION GRANT PROGRAM Letter of Intent

Please complete and submit the Letter of Intent by Friday June 30, 2023 by 4:00 P.M.

Provide all information requested in one comprehensive PDF document, including deeds. This should be submitted electronically via e-mail to <a href="mailto:morristrailgrant@morrisparks.net">morristrailgrant@morrisparks.net</a>.

1) PROJECT NAME:	
<ol><li>FUNDING CATEGORY: (check of</li></ol>	one)
Design & Permitting Ap	plication (requires pre-application meeting) Construction
Application-MINOR (red	quires pre-approval and pre-application meeting) Construction
☐ Application-MAJOR (red	quires pre-application meeting)
3) PROJECT CATEGORY:	
□ New Trail	☐ Trail Enhancement
The Trail Enhancement category is f	for projects that propose to improve design and/or surface type of
existing trails to accommodate incre	eased capacity and/or make the trail ADA compliant. The Trail
Enhancement category is not intend	ded to be an in-kind replacement of current conditions. Deferred
maintenance activities are not eligib	ole under this category.
4) APPLICANT INFORMATION:	
Municipality:	
Address:	City/State/Zip:
Address	city/state/zip
5) PROJECT CONTACT INFORMATIO	ON:
	nicipal employee who will serve as the primary point of contact for the project.
	eligible to serve as project contact.
Name & Title:	
	_Email:
c) property outsigned in venice	ATION:
6) PROPERTY OWNERSHIP VERIFIC	
	olicant shall verify ownership and/or authorization of use through legal ments of ALL properties the proposed project will be constructed.
agreement(s) such as deeds or ease	ments of ALL properties the proposed project will be constructed.
All property must be permanently r	preserved public parkland (via deed restrictions), easements permanently dedicat

All property must be permanently preserved public parkland (via deed restrictions), easements permanently dedicated for public parkland use.

Provide copies of deeds and/or agreements such as easements verifying ownership of property for each parcel. Provide a summary of all parcels in the chart provided including ownership information.

Please note if an easement is in the process of being acquired submit a letter from the property owner demonstrating their willingness to approve said easement to the applicant for the referenced project with this Letter of Intent submission.

REMINDER - The Trail Construction Grant Applications are due on July 28, 2023.

## 2023 TRAIL CONSTRUCTION GRANT PROGRAM Letter of Intent

	Type of Ownership		Block	Lot	Permanently Preserved Public Parkland	Name of Owner
PARCEL NO. 1	Fee Simple	Easement			□Yes □No	
PARCEL NO. 2	Fee Simple	Easement			□Yes □No	
PARCEL NO. 3	Fee Simple	Easement			□Yes □No	
PARCEL NO. 4	Fee Simple	Easement			□Yes □No	
PARCEL NO. 5	Fee Simple	Easement			□Yes □No	
PARCEL NO. 6	Fee Simple	Easement			□Yes □No	

#### 7) PROJECT MAP:

Provide a project map that shows the proposed trail location. Label all block and lot information for all of the parcels required to complete the project. Parcel information shall also be listed separately in the chart above.

#### 8) ESTIMATED PROJECT COSTS:

CHOOSE ONE: Below, provide ESTIMATED project costs for either Design or Construction funding category you are applying for. Include matching funds and anticipated requested grant amount.

PHASE 1-DESIGN & PERMITTING	AMOUNT
TOTAL DESIGN FEE	\$
MATCHING FUNDS (20% Min.)	-\$
AMOUNT OF REQUESTED  GRANT	s

Subtract matching funds from project total to calculate the requested grant amount

PHASE 2-CONSTRUCTION	AMOUNT
TOTAL CONSTRUCTION COSTS	\$
MATCHING FUNDS (20% Min.)	-\$
AMOUNT OF REQUESTED  GRANT	<u>s</u>

Subtract matching funds from project total to calculate the requested grant amount

#### 9) SIGNATURE:

#### Mayor's Signature (required)

Date

REMINDER: Applications are due on July 28, 2023 including the following:

- 1) Verification of all matching funds.
- 2) Completed application and supplemental materials.
- Governing Body Resolution stating that the local municipality is in support of the project and will provide full funding in advance, given the grant will be reimbursed upon completion of the project.

REMINDER - The Trail Construction Grant Applications are due on July 28, 2023.

## Application Process MORRIS COUNTY



### **DESIGN & PERMITTING or CONSTRUCTION**


- Application (fillable form for submission)
- Instructions
- Checklist

### Website:

Trail Construction Grant Program – Morris County, NJ (morriscountynj.gov)

2023 MORRIS COUNTY TRAIL CONSTRUCTION GRANT PROGRAM

## Application Process MORRIS COUNTY TRAIL TO TRAIL



### **DESIGN & PERMITTING**


## Reflects/Conveys

- Feasibility Assessment
- Project Needs
- Proposal reflects tasks necessary to prepare required end product -Construction Documents & Permitting

### **Final Products**

- Construction Documents
  - 1. Final Design Plans
  - 2. Bid Specifications
  - 3. Engineering Estimate
  - 4. Permit Approvals

## Application Process MORRIS COUNTRAIL TRAIL TRAIL



### CONSTRUCTION

## Reflects/Conveys

- Construction Readiness
- Completed Construction Documents
- Permits (pending with verification of review)
- Sound Practice

### **Final Products**

- Operational Trail Facility
- Maintain for 20-Years

#### **CHECKLIST - 2023 DESIGN APPLICATION**

### **DESIGN**

1)	APPLICANT INFORMATION & SIGNATURES
2)	PROJECT CATEGORY & TYPE
3)	PROJECT DESCRIPTION Updated
4)	PROJECT MAPS & SITE PHOTOS
5)	PROJECT FEASIBILITY New
6)	DESIGN PROPOSAL, FEE & SCHEDULE Updated
7)	PROJECT COSTS, MATCH & REQUESTED GRANT
8)	PRELIMINARY CONSTRUCTION COST ESTIMATE
9)	FUNDING STRATEGY New
10)	TRAIL DESIGN INTENT
11)	SUPPORT DOCUMENTATION

#### **CHECKLIST - 2023 CONSTRUCTION APPLICATION**

### **CONSTRUCTION**

1) APPLICANT INFORMATION & SIGNATURES

2)	PROJECT CATEGORY & TYPE
3)	PROJECT DESCRIPTION Updated
4)	PROJECT MAPS & SITE PHOTOS
5)	PROJECT READINESS New
6)	CONSTRUCTION DOCUMENTS
7)	CONSTRUCTION COSTS, MATCH & REQUESTED GRANT
8)	FUNDING STRATEGY New
9)	TRAIL DESIGN INTENT
10)	SUPPORT DOCUMENTATION

# Application Process MORRIS COUNTY TRAIL. TRAIL.

# **PROGRAM**

## **PROJECT DESCRIPTION**

- **APPLICANT INFORMATION & SIGNATURES**
- PROJECT CATEGORY & TYPE
- **PROJECT DESCRIPTION** Updated

#### REQUIRED INFORMATION


- a) Description of project goals and objectives
- b) Meets accessibility standards (Title II, PROWAG, ADA)
- c) Provides access to major destinations such as significant natural, cultural or historic features
- Accommodates multiple trail user types
- e) Connects with existing trail network (local, regional, State and/or Federal)
- Provides logical terminus
- Consistent with short and long-term planning goals and municipal, County or State initiatives
- Project is of regional significance
- Demand (TRAIL ENHANCEMENT ONLY): increases capacity and/or ADA access



IORRIS CANA

ing districts and iron mine railroads that reached up into hilly areas where the canal couldn't go. Each of

across the heart of Moris Coursy with many Greenway sites for you to visit. And addition, the map below includes a few nearby locations in Sussex and War includes a few nearby locations in Sussex and War includes a few nearby locations in Sussex and War includes a few nearby locations in Sussex and War includes a few nearby locations in Sussex and War includes a few nearby locations in Sussex and War includes a few nearby locations are not sometimes when the sum of the ren Counties that shouldn't be missed. Many Morris
County towns like Boonton, Rockaway and Wharton are destinations that are easy to find and have lots







## Application Process MORRIS COUNTY

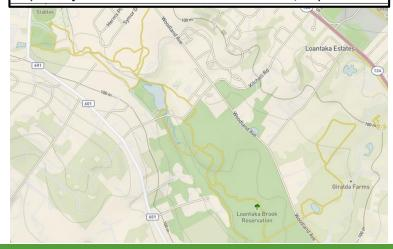
# **PROGRAM**

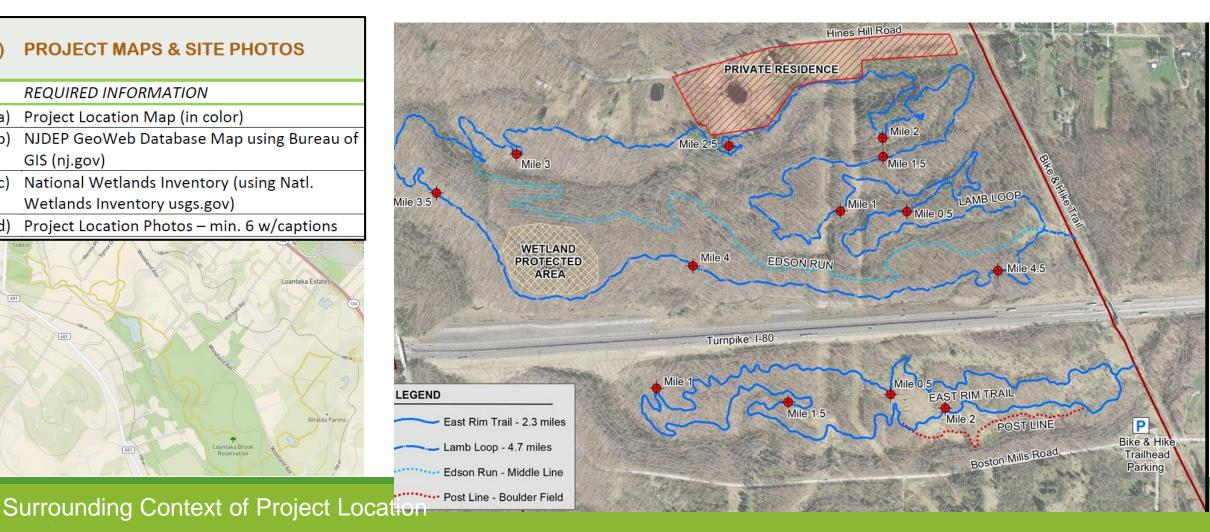
### **PROJECT MAPS & SITE PHOTOS**

#### **PROJECT MAPS & SITE PHOTOS**

#### REQUIRED INFORMATION

- a) Project Location Map (in color)
- b) NJDEP GeoWeb Database Map using Bureau of GIS (nj.gov)
- c) National Wetlands Inventory (using Natl. Wetlands Inventory usgs.gov)
- d) Project Location Photos min. 6 w/captions





# Application Process MORRIS COUNTY TRAIL TRAIL

# **PROGRAM**

### **PROJECT MAPS & SITE PHOTOS**

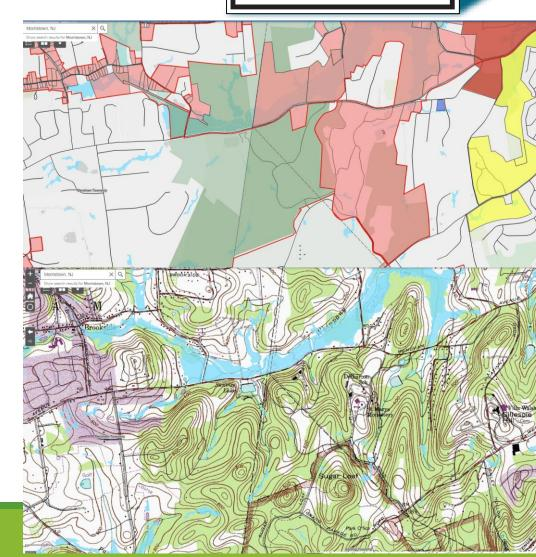
4) PROJECT MAPS & SITE PHOTOS

REQUIRED INFORMATION

- b) NJDEP GeoWeb Database Map Using Bureau of GIS (nj.gov) as a resource, create a map of the project location and immediate surrounds. Include relevant data layers such as historic, environmental, natural and/or cultural resource that may impact the design and/or construction of the proposed trail project.
- National Wetlands Inventory Using National Wetlands Inventory (usgs.gov) as a resource, create a map of the project location and immediate surrounds to show designated wetland and riparian areas. Include the proposed trail on the map.
- d) Project Location Photos Provide a minimum of 6 photos (with captions) highlighting existing features of the project location as described in Section 3. Include a key sheet noting specific location of each photo.

https://www.nj.gov/dep/gis/geowebsplash.htm

https://tinyurl.com/5n84aap8



# Application Process MORRIS COUNTY TRAIL. TRAIL.



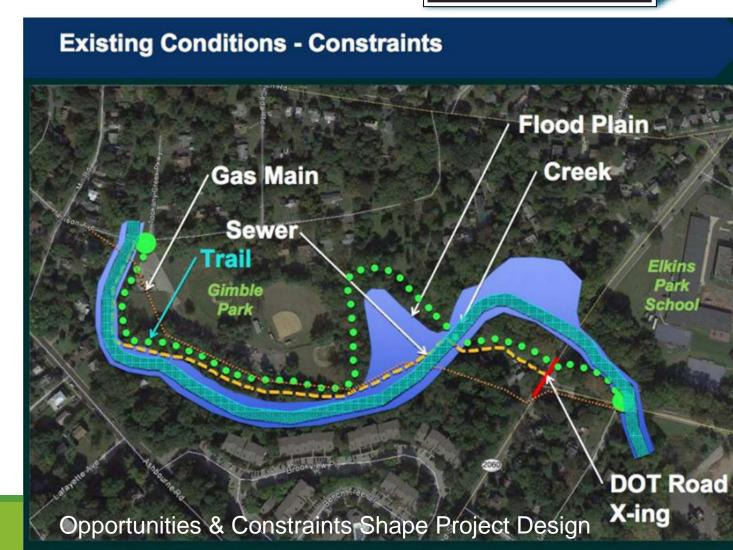
### **PROJECT FEASIBILITY**

**PROJECT FEASIBILITY** 

New

#### REQUIRED INFORMATION

- a) Will project impact streams, rivers, lakes, etc.?
- i. If yes, is this an area regulated by NJDEP?
- b) Will project be built in area of slopes exceeding 12%?
- i. If yes, identify areas of steep slopes (12% or above) within the project area.
- Are there additional existing environmental constraints located in the project area not listed above?
- What is the proposed square footage of the proposed trail?
- e) Separate from the trail, provide the estimated square feet of the proposed developed areas such as parking, trailheads, etc.
  - i. Does the combined total of items d & e (above) exceed ¼ acre?
- ii. If yes, does the design proposal in Section 6 include a task for stormwater management?
- iii. If no, explain generally how drainage will be handled.
- f) Identify all permits anticipated to complete the design of the proposed trail project.



## Application Process MORRIS COUNTY

**PROGRAM** 

PROJECT FEASIBILITY

**PROJECT FEASIBILITY** 

New

#### REQUIRED INFORMATION

- a) Will project impact streams, rivers, lakes, etc.?
- i. If yes, is this an area regulated by NJDEP?
- b) Will project be built in area of slopes exceeding 12%?
- i. If yes, identify areas of steep slopes (12% or above) within the project area.
- Are there additional existing environmental constraints located in the project area not listed above?
- What is the proposed square footage of the proposed trail?
- e) Separate from the trail, provide the estimated square feet of the proposed developed areas such as parking, trailheads, etc.
  - i. Does the combined total of items d & e (above) exceed ¼ acre?
- ii. If yes, does the design proposal in Section 6 include a task for stormwater management?
- iii. If no, explain generally how drainage will be handled.
- f) Identify all permits anticipated to complete the design of the proposed trail project.



## Application Process MORRIS COUNTRAIL TRAIL TRAIL



## DESIGN PROPOSAL, FEE & SCHEDULE

6)	DESIGN PROPOSAL, FEE & SCHEDULE	
	REQUIRED INFORMATION	
a)	Design Proposal	Updated
b)	Design Fee	
c)	Design Schedule	

## **Design Services**

(min., as required)

- Survey
- Environmental Permitting
- Stormwater Management
- Structural
- Construction Documents
- Bid Specifications
- Final Engineers Cost Estimate

# Application Process MORRIS COUNTERAIL TO TRAIL T



### DESIGN PROPOSAL, FEE & SCHEDULE

6)	DESIGN PROPOSAL, F	SIGN PROPOSAL, FEE & SCHEDULE			
	REQUIRED INFORMATION				
a)	Design Proposal	Updated			
b)	Design Fee				
c)	Design Schedule				

### **Design Fee**

- Task & Hourly Breakdown
- Line Item & Lump Sum Not Accepted

### **Design Schedule**

- 2-Years to Complete
- Extensions Available

# Application Process MORRIS COUNTY TRAIL TRAIL

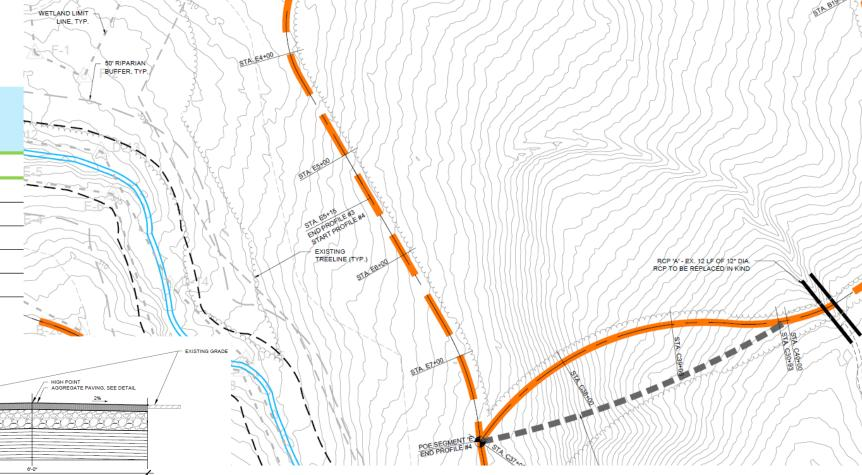
**PROGRAM** 

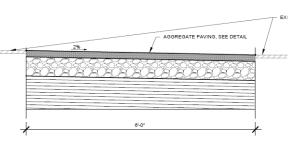
# **CONSTRUCTION DOCUMENTS**

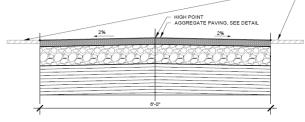
#### **CONSTRUCTION DOCUMENTS**

#### REQUIRED INFORMATION

- Final Design Plans
- Specifications
- Engineer's Construction Cost Estimate
- Permit Approvals
- Construction Schedule







6' AGGREGATE 2% CROWN PROFILE

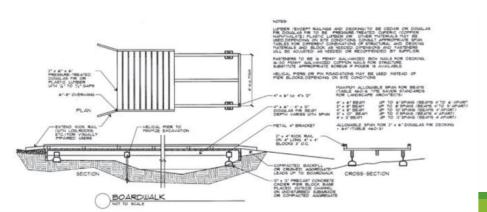
# Application Process MORRIS COUNTY TRAIL. TRAIL.

# **CONSTRUCTION DOCUMENTS**

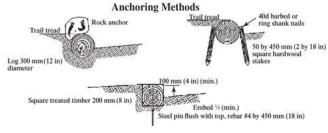
#### **CONSTRUCTION DOCUMENTS**

#### REQUIRED INFORMATION

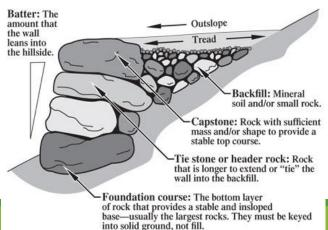
- Final Design Plans
- **Specifications**
- Engineer's Construction Cost Estimate
- Permit Approvals
- Construction Schedule



# Log or Treated Timber Waterbar and Anchors Top of waterbar is 150 mm (12 in) above surface on upgrade side



#### **Rock Retaining Wall Terminology**





**PROGRAM** 

### **CONSTRUCTION DOCUMENTS**

#### **CONSTRUCTION DOCUMENTS**

#### REQUIRED INFORMATION


- Final Design Plans
- Specifications
- Engineer's Construction Cost Estimate
- Permit Approvals
- Construction Schedule

				UN	IT	QUA	1111
	TEM #	-	CRIPTION	L	.5.		1
PEC	#1	CI	EARING SITE, SECTION "A"	1	.5.		1
201	2	+	STE SECTION B & C	1	C.Y.	1	100
	3		" ROAD STONE INSTALLED (IF AND WHERE DIRECTED)	-	NIT	+	2
302 606	4	15	TEEL FOOTBRIDGE, 5' WIDE	+	LF.		650
601	5	15	OUBLE-WALL PIPED DURING STONE	1			
			AND WHERE DIRECTED DOWN WALKWAY EXCAVATION)  STONE WALKWAY, 5' WIDE - 6" DGA, 2"  STONE DUST	+	5.Y.		1260
606	6				UNI	r	6
612	+	7	SIGN, GUIDE, FURNISHED AND INSTALLE ON SIGN POST	-	UNI	T	12
012			WERS FURNISHED		UN	"	
612		8	AND INSTALLED TOPSOIL 4"		5.	Y	756
804	4	9	TOPSOILING, SCREENED TOTAL THICK (IF AND WHERE DIRECTED)	ND/	5	Υ.	756
806		10	FERTILIZING & SEEDING (MEADOW A OR WILDFLOWER MIX) AND STRAW A MULCH (IF AND WHERE DIRECTED	AND			

r's Cost Estimate the Frelinghuysen Arboretum act No. 65-19 nship, Morris County

1					
١	iption		Unit Price		Total
١		\$	32,000.00	\$	32,000.00
_	ch	\$	1,000.00	\$	2,000.00
_	rricades, cones, flags, etc.	\$	1,000.00	\$	1,000.00
	traffic directors	\$	10,000.00	\$	10,000.00
	7	\$	1.00	\$	8,500.00
_	ar foot	\$	4.00	\$	4,600.00
	per LF	\$	10.00	\$	70,000.00
_	directed	\$	40.00	\$	20,000.00
	ck), stockpile on site, per	\$	20.00	\$	15,000.00
	o thew & existing trail to be	\$	12.00	\$	56,400.00
g	(new & existing trail to be	Ś	12.00	Ś	51.600.00

$\underline{4300}$ Earthwork - fine grading (new & existing trail to be resurfaced per specs), per SY	\$	12.00	\$	51,600.00
3000 Milling (2" depth), per SY	\$	1.50	\$	4,500.00
450 Full depth asphalt removal, per SY	\$	12.00	\$	5,400.00
245 Paving - hot mix asphalt I-5 (1.5" depth) per ton	\$	200.00	\$	49,000.00
$\underline{37}$ Paving - hot mix asphalt I-5 (1.5" depth) per ton, if and where directed	\$	180.00	\$	6,660.00
	3000 Milling (2" depth), per SY  450 Full depth asphalt removal, per SY  245 Paving - hot mix asphalt I-5 (1.5" depth) per ton	3000 Milling (2" depth), per SY \$ 450 Full depth asphalt removal, per SY \$ 245 Paving - hot mix asphalt I-5 (1.5" depth) per ton \$	3000 Milling (2" depth), per SY       \$ 1.50         450 Full depth asphalt removal, per SY       \$ 12.00         245 Paving - hot mix asphalt I-5 (1.5" depth) per ton       \$ 200.00	3000 Milling (2" depth), per SY       \$ 1.50 \$         450 Full depth asphalt removal, per SY       \$ 12.00 \$         245 Paving - hot mix asphalt I-5 (1.5" depth) per ton       \$ 200.00 \$



### COSTS, MATCH & **REQUESTED GRANT**

PROJECT COSTS, MATCH & REQUEST

#### REQUIRED INFORMATION

- Design Fee
- Matching Funds
- Requested Grant

### **Design Fee OR Construction Costs**

Section 6

### **Matching Funds**

Section 9

### Requested Grant

- Equals Fee Match
- Max Award 15% of Est Construction Costs

**2023 MORRIS COUNTY TRAIL CONSTRUCTION GRANT PROGRAM** 



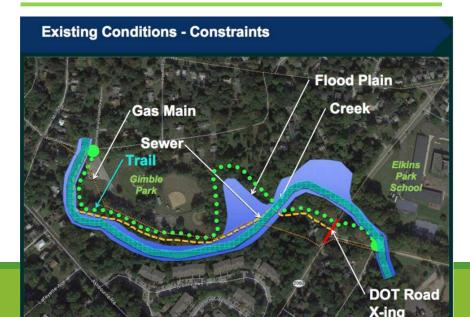
# PRELIMINARY CONSTRUCTION

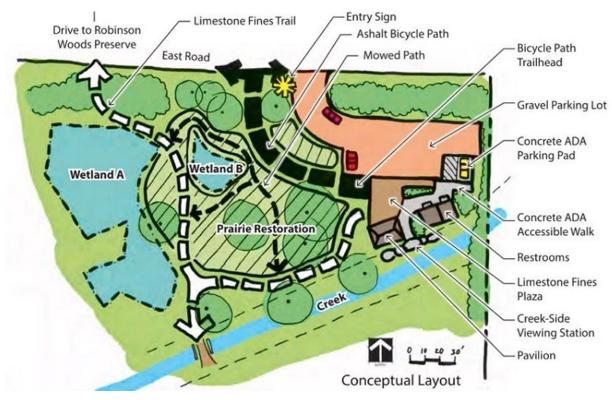
**COSTS ESTIMATES** 


PRELIMINARY CONSTRUCTION COST

REQUIRED INFORMATION

a) Preliminary Construction Cost Est







### **FUNDING STRATEGY**

#### FUNDING STRATEGY

#### REQUIRED INFORMATION

- Matching Funds (20% minimum)
- i. Cash
- ii. Other Grants
- iii. In-kind Contribution
- iv. Indirect Services
- b) Long-Term Funding

- a) Matching Funds (20% minimum) Provide a description of how a minimum of 20% matching funds will be achieved. Multiple sources may apply.
  - If using cash, describe what specific funding source will be used.
  - If other grant resources are being used to fulfill the required match, applicants must provide the name of the grant and awarding agency, along with a copy of the award letter verifying the amount of award with this application.
- If using in-kind services to fulfill required match, applicants must provide detailed description of services to be provided, manpower allocated and breakdown of associated costs. An "Evidence of Resource Commitment" letter must also be submitted with this application authorizing staff time and resources to be dedicated, as requested in Section 11b.
- If using indirect costs to fulfill required match, applicants must include a copy of the approved agreement, where the municipality authorizes specific professional services to be performed for the project, including associated fees.
- Long-Term Funding provide a brief description of the anticipated strategy to fund the construction costs of the project being submitted with this application.

# Application Process MORRIS COUNTY TRAIL. TRAIL.

# PROGRAM

# TRAIL DESIGN INTENT

#### 10) TRAIL DESIGN INTENT

#### REQUIRED INFORMATION

- Trail Class
- Designated Use
- Surface Type
- **Design Features**

#### . Trail Class - select all that apply and include length

	CLASS TYPE	DESCRIPTION	LENGTH (feet/mile)
_			(leet/fille)
	Trail Class 1:	Minimally Developed	
	Trail Class 2:	Moderately Developed	
	Trail Class 3:	Developed	
	Trail Class 4:	Highly Developed	
	Trail Class 5:	Fully Developed	

#### Designated Use - select all that apply


NON-MOTORIZED	MOTORIZED
Pedestrian/Hiker	Motorized (off-road use)
Biking/Mountain Biking	ATV (all-terrain vehicle or quad)
Equestrian	Off Highway Vehicle (OHV-jeeps, etc.)
Mixed Use	

#### c. Surface Type - select all that apply

IMPERVIO	US SURFACE	POROUS	SURFACE
TYPE	LENGTH (feet/mile)	TYPE	LENGTH (feet/mile)
Concrete		Wood Chips/Mulch	
Asphalt		Gravel/Stone Dust	
Boardwalk		Native Soil	
Other		Porous Pavement	

#### Design Features

FEATURE					
Trail Width (inches/feet)					
Target Grade (percent)	0.00%				
Clearing Width (feet/inches)					
Shoulder Width (feet/inches)					





### TRAIL DESIGN INTENT

#### 10) TRAIL DESIGN INTENT

#### REQUIRED INFORMATION


- Trail Class
- Designated Use
- Surface Type
- Design Features



#### **Trail Design Parameters** Hiker/Pedestrian (FSH 2309.18, Section 23.11, Exhibit 01)

Design Parameters are technical guidelines for the survey, design, construction, maintenance, and assessment of National Forest System trails, based on their Designed Use and Trail Class and consistent with their management intent. Local deviations from any Design Parameter may be established based on trail-specific conditions, topography, or other factors, provided that the deviations are consistent with the general intent of the applicable Trail Class.

Designed Use HIKER/PEDESTRIAN		Trail Class 1	Trail Class 2	Trail Class 32	Trail Class 42	Trail Class 52
Design Tread Width	Wilderness (Single Lane)	0" – 12"	6" – 18"	12" – 24" Exception: may be 36" – 48" at steep side slopes	18" – 24" Exception: may be 36" – 48" at steep side slopes	Not applicable
	Non-Wilderness (Single Lane)	0" – 12"	6" – 18"	18" – 36"	24" - 60"	36" - 72"
	Non-Wilderness (Double Lane)	36"	36"	36" - 60"	48" - 72"	72" – 120"
	Structures (Minimum Width)	18"	18"	18"	36"	36"
Design Surface <sup>3</sup>	Туре	Native, ungraded May be continuously rough	Native, limited grading May be continuously rough	Native, with some onsite borrow or imported material where needed for stabilization and occasional grading Intermittently rough	Native with improved sections of borrow or imported material, and routine grading Minor roughness	Likely imported material, and routine grading Uniform, firm, and stable
	Protrusions	≤ 24" Likely common and continuous	≤ 6" May be common and continuous	≤ 3″ May be common, not continuous	≤ 3" Uncommon, not continuous	No protrusions
	Obstacles (Maximum Height)	24"	14"	10"	8"	No obstacles
Design	Target Grade	5% - 25%	5% – 18%	3% - 12%	2% - 10%	2% - 5%
Grade <sup>3</sup>	Short Pitch Maximum	40%	35%	25%	15%	5% FSTAG: 5% – 12% <sup>2</sup>
	Maximum Pitch Density	20% - 40% of trail	20% - 30% of trail	10% – 20% of trail	5% - 20% of trail	0% – 5% of trail



### **SUPPORT DOCUMENTATION**

#### 11) SUPPORT DOCUMENTATION

#### REQUIRED INFORMATION

- Governing Body Resolution
- **Evidence of Resource Commitment**
- Agency Authorization

- a) Governing Body Resolution Provide a Governing Body Resolution supporting the advancement of the design for the proposed trail project and approval to apply to the Morris County Trail Construction Grant. The Resolution shall include an acknowledgement that the municipality is responsible to provide advanced funding of the entire project, and that the grant will be distributed as a reimbursement upon the satisfactory completion of construction documents. Microsoft Word - Sample Resolution.docx (morriscountynj.gov)
- b) Evidence of Resource Commitment If applicable, provide an "Evidence of Resource Commitment" letter endorsed by an official agent for all groups, agencies, and entities providing in-kind services to complete the project. The letter shall outline what specific services will be provided along with estimated costs associated with these services. This shall be consistent with the information outlined in Section 4 of this application.

This includes letters from managers of internal divisions expected to complete work on the project such as engineers, DPW and/or maintenance crews, etc.

c) Agency Authorization – If applicable, provide a letter from the agency of ownership confirming approval to allow the proposed trail to cross a public road/public right-of-way.

2023 MORRIS COUNTY TRAIL CONSTRUCTION GRANT PROGRAM

# Application

# DESIGN & PERMITTING or CONSTRUCTION

- Application (submit)
- Instructions
- Checklist

### Website:

<u>Trail Construction Grant Program –</u>
Morris County, NJ (morriscountynj.gov)

**2023 MORRIS COUNTY TRAIL CONSTRUCTION GRAP** 

#### CHECKLIST - 2023 DESIGN APPLICATION

DD	$^{\circ}$	EC	TA	IAB	

#### NAME OF PREPARER:

#### DATE

#### 1) APPLICANT INFORMATION & SIGNATURES

	REQUIRED INFORMATION	COMPLETE	COMMENT
a)	Name of Project	YES	
b)	Municipal Contact Info. & Signature	YES	
c)	Project Designer Contact Info. & Signature	YES	
d)	Mayor's Contact Info. & Signature	YES	_

#### PROJECT TYPE

REQUIRED INFORMATION	COMPLETE	COMMENT
2.1) Major Construction	YES	
a) New Construction – design new trail facility	YES	
b) Trail Enhancement – improve existing trail,		
increase capacity and/or access	YES	

#### 3) PROJECT DESCRIPTION

	REQUIRED INFORMATION	COMPLETE	COMMENT
a)	Description of project goals and objectives	YES	
b)	Meets accessibility standards (Title II,	[ ]	
	PROWAG, ADA)	YES	
c)	Provides access to major destinations such as		
	significant natural, cultural or historic features	YES	
d)	Accommodates multiple trail user types	YES	
e)	Connects with existing trail network (local,		
	regional, State and/or Federal)	YES	
f)	Provides logical terminus	YES	
g)	Consistent with short and long-term planning goals and municipal, County or State initiatives	YES	
h)	Project is of regional significance	YES	
i)	Demand (TRAIL ENHANCEMENT ONLY): increases capacity and/or ADA access	YES .	

# Resources

### PROGRAM RESOURCES

- Best Practices
- Means & Methods
- Education

### Website:

<u>Trail Construction Grant Program – Morris County, NJ</u> (morriscountynj.gov)

**2023 MORRIS COUNTY TRAIL CONSTRUCTION GRANT PROGRAM** 



Trail Planning, Design & Development Guidelines

Minnesota Department of Natural Resources

This 300-page spiral-bound publication, several yea comprehensive "how-to" guidebook for developing al

by Minnesota Department of Natural Resources



Planning for Greenways


A Guidebook for

**New Jersey Communities** 

rail Fundamentals

Trail Management Objectives

# Program Overview



### **AGENDA**

- Background of Program
- Eligibility
- General Requirements
- Basics Funding Categories
- Application Process
- Resources
- Evaluation Process
- Lessons Learned







# **Evaluation Process**




### **Confirm Eligibility**

Meets basic requirements

# **Post-Application Submission Meeting**

- Staff discretion
- Verify project approach and detail
- May require additional revisions to application and design

# **Evaluation Process**



# **Trail Program Advisory Committee Review**

- Evaluation Criteria (Guidelines)
- Project Readiness & Understanding
- Questions & Answer (E-mail)
- Deliberations
- Recommendations to County Commissioners


# Lessons Learned



### **Don't Rush Application**

- Complete Feasibility Assessment
- Understand Needs & Costs
- Meet with NJDEP
- More than a Desktop Exercise
- Ask for What Your Project Needs

# Lessons Learned



### **Don't Rush Application**

- Design it Right the First Time
- > Find Out Who the Users Are
- No Additional Funds Awarded
- > 20-Year Requirement for Maintenance
- Ask for What Your Project Needs




- 1. LETTER OF INTENT (Friday June 30)
- 2. APPLICATION (Friday July 29)

### Website:

Trail Construction Grant Program – Morris County, NJ (morriscountynj.gov)

2023 MORRIS COUNTY TRAIL CONSTRUCTION GRANT PROGRAM

# Program Overview



### **AGENDA**

- Background of Program
- Eligibility
- General Requirements
- Basics Funding Categories
- Application Process
- Resources
- Evaluation Process
- Lessons Learned







# Tilikalık Tilikalık Program Civerinen

### **Contact:**

- Denise Chaplick
- > 973-326-7605
- dchaplick@morrisparks.net